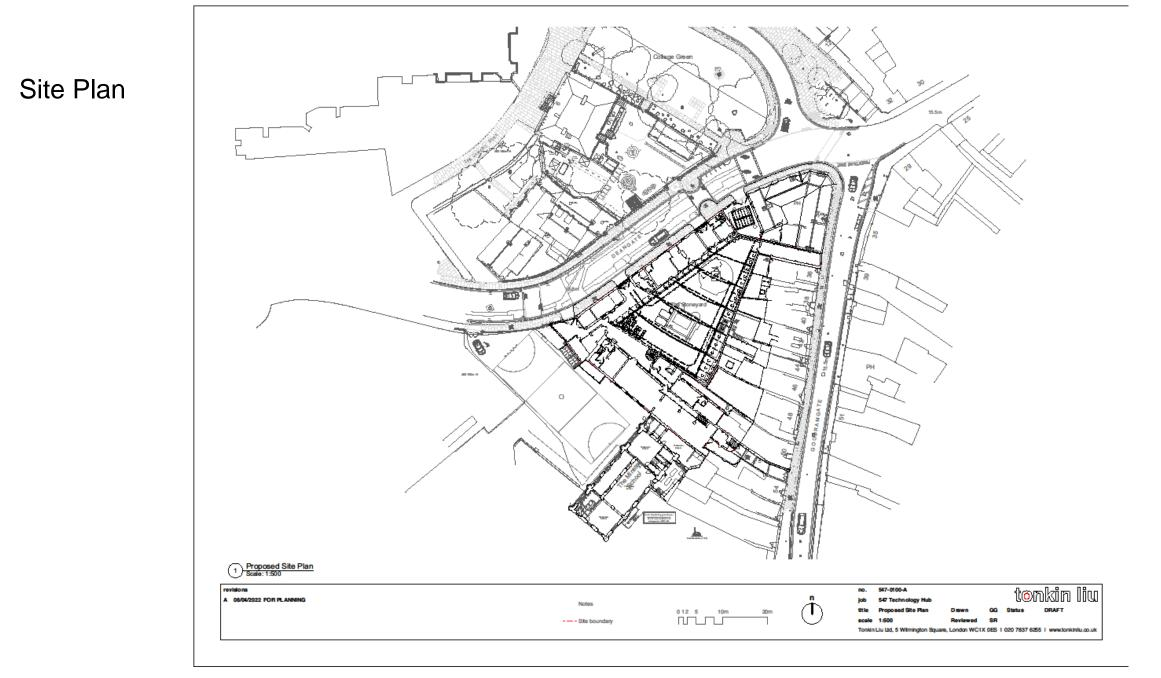


Planning Committee B

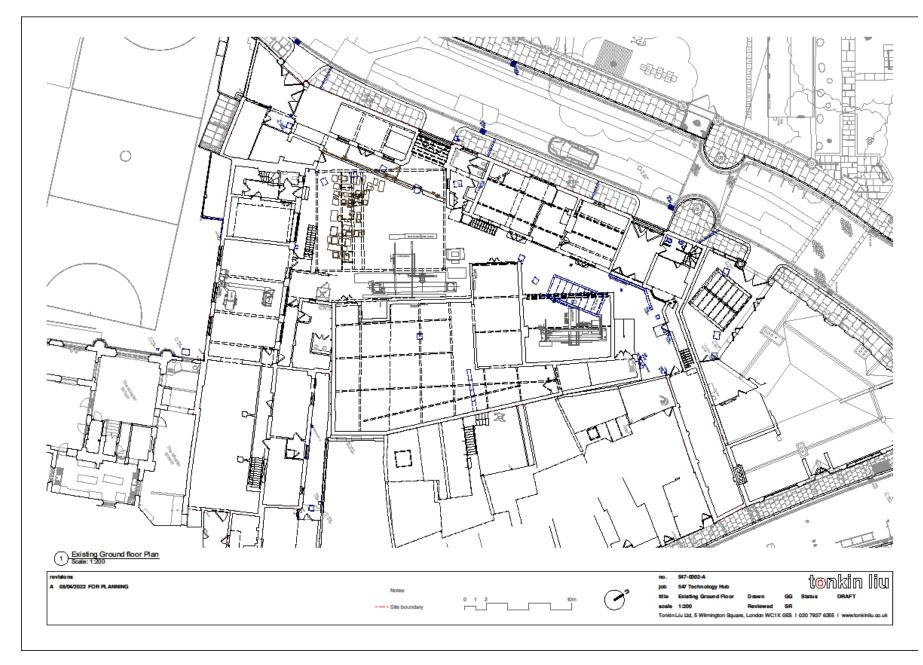
22/00788/FUL and 22/00789/LBC Minster Stoneyard 4 Deangate

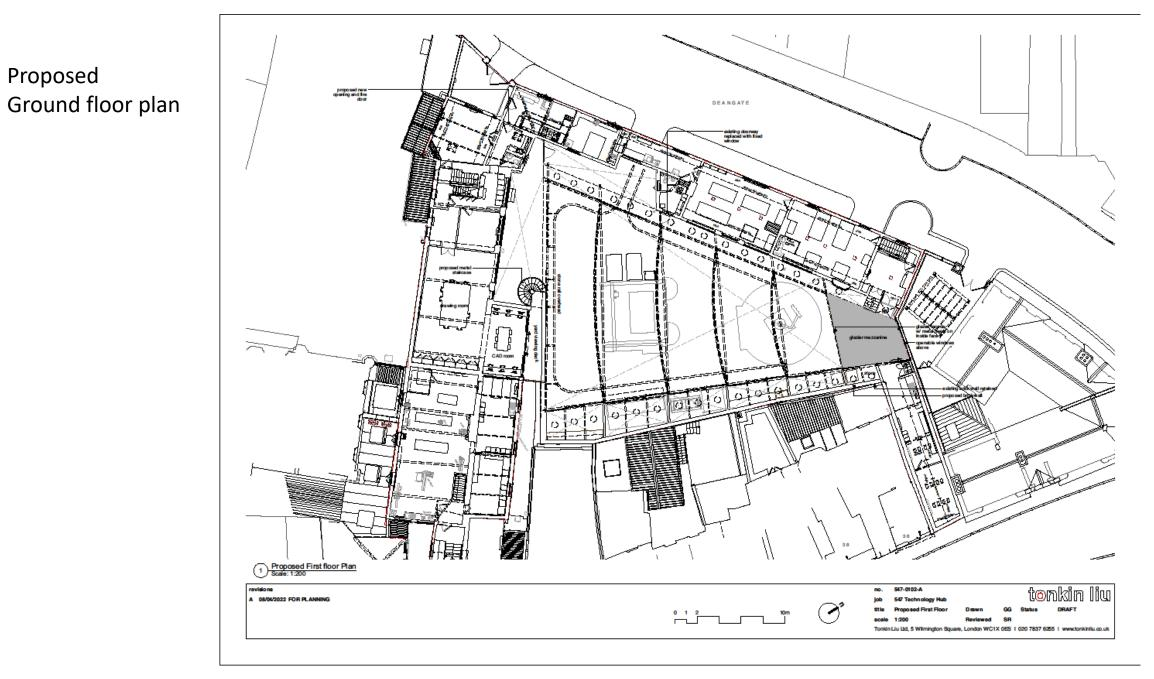


Google 'Globe View' Image



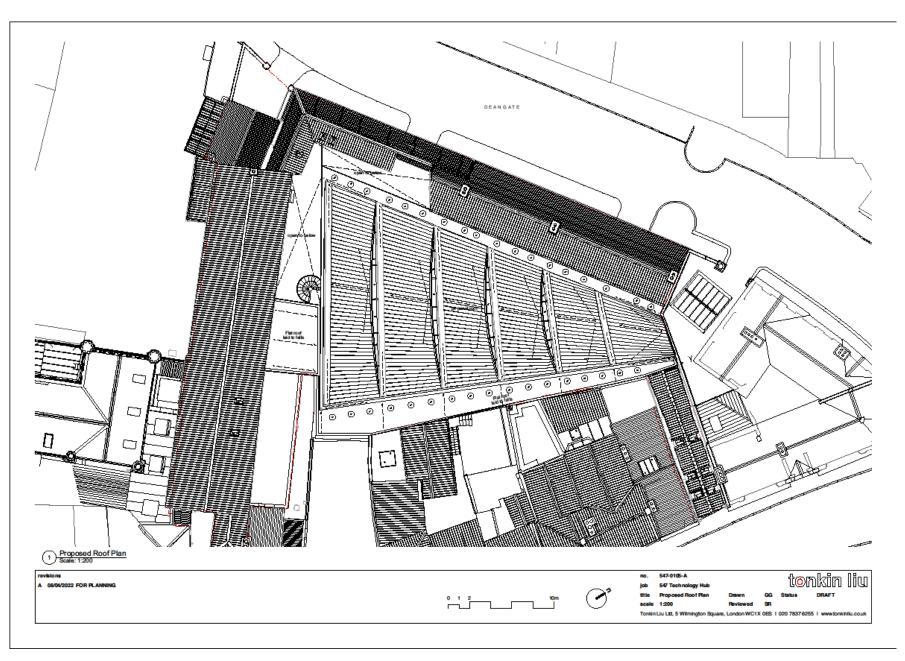
Existing Ground floor plan

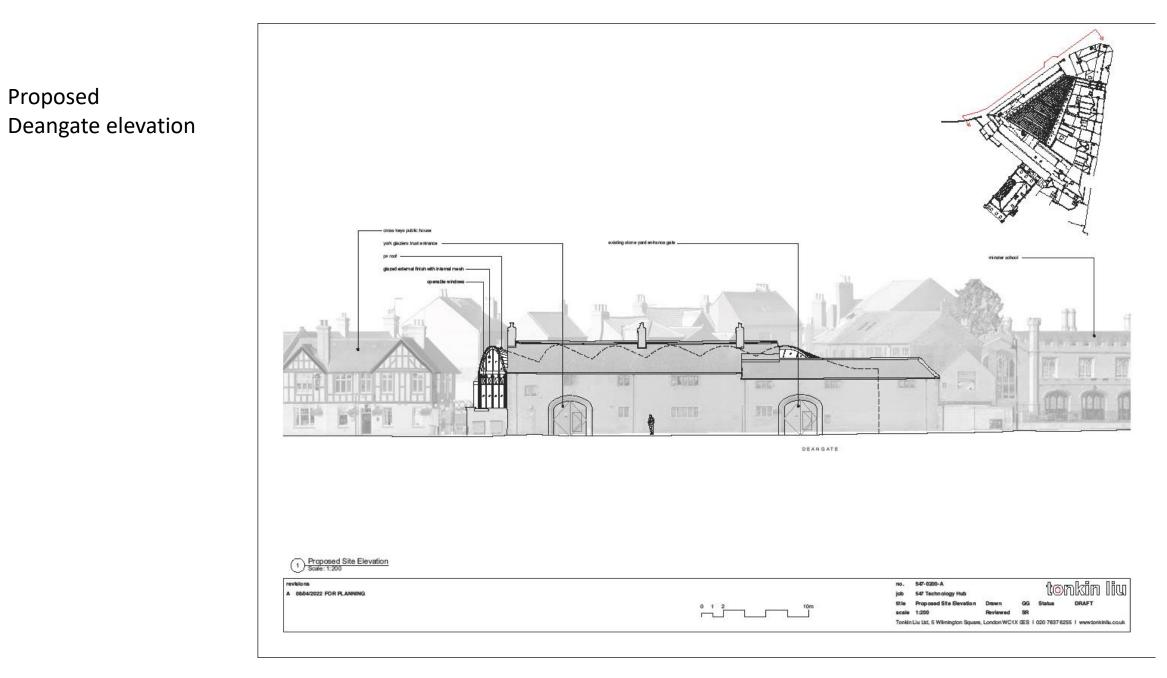


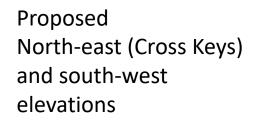


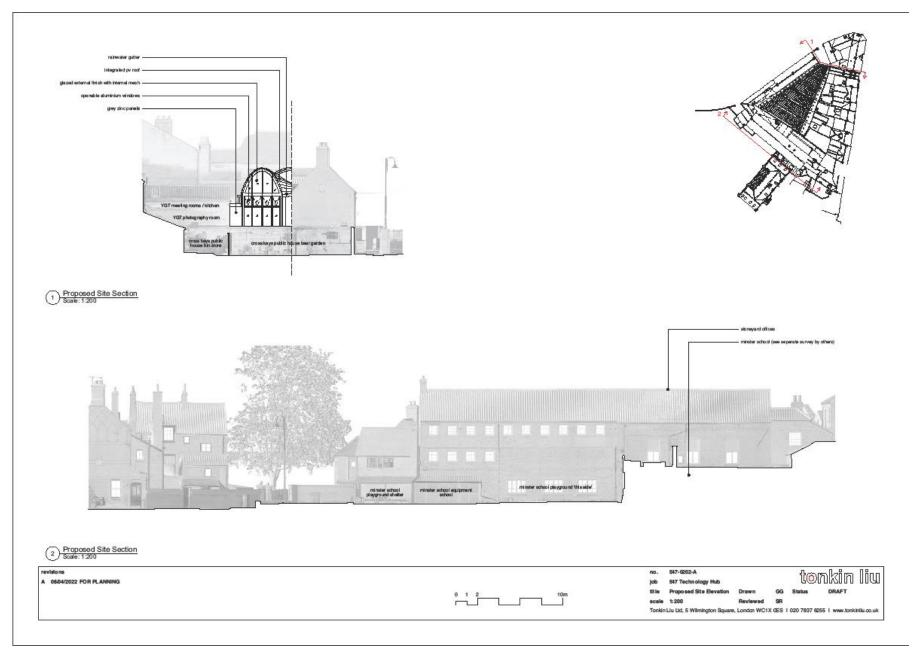




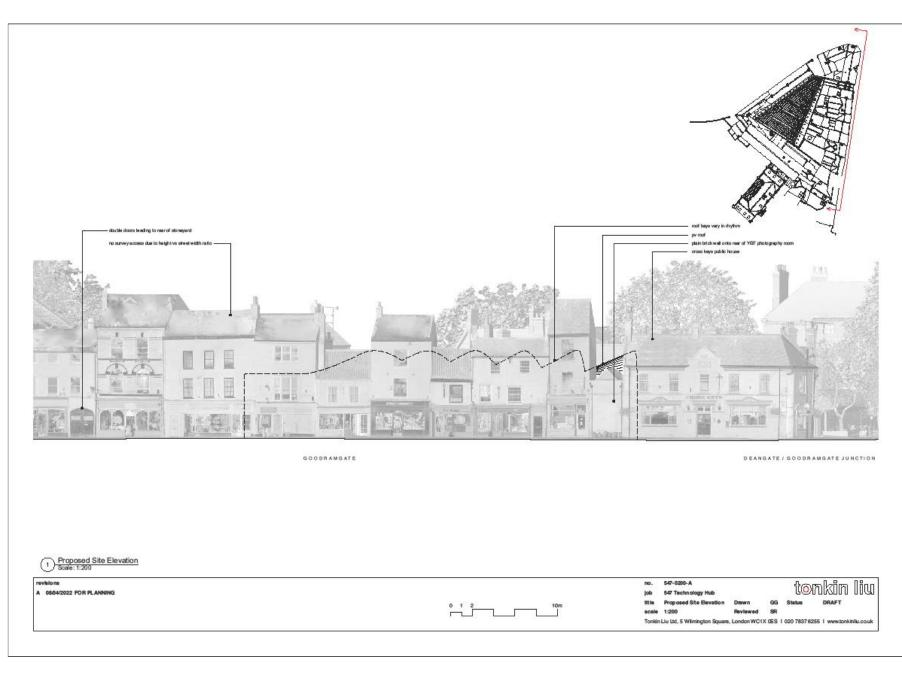




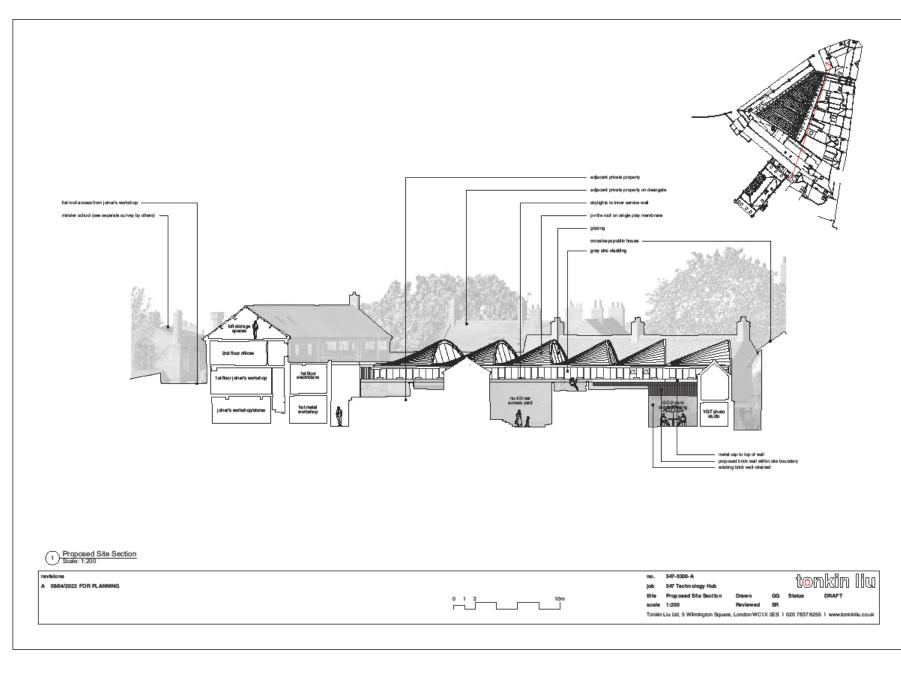




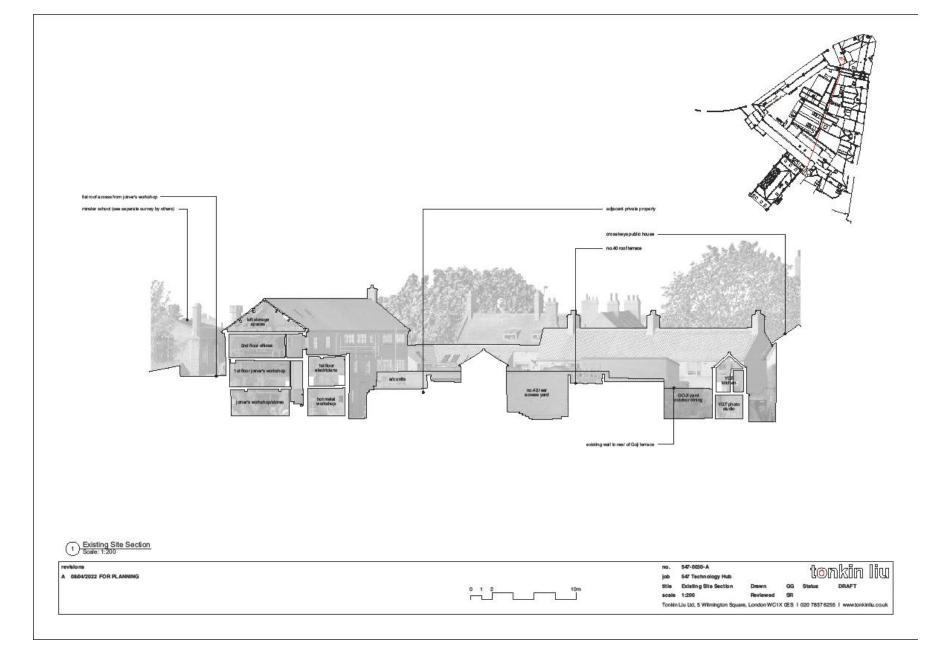
Proposed Goodramgate elevation

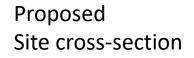


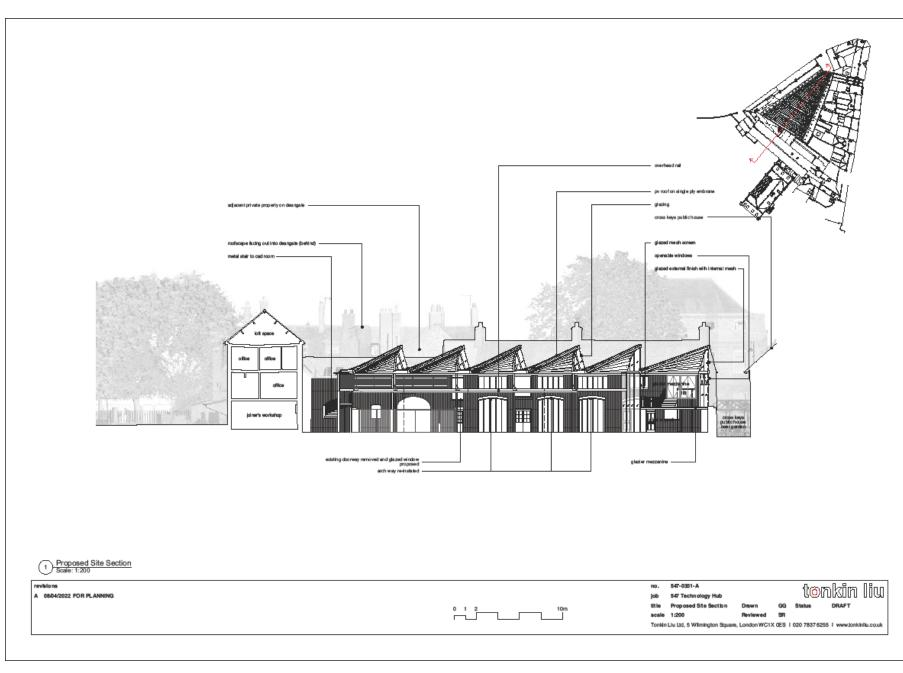
Proposed Goodramgate cross-section



Existing Goodramgate Cross-section







3D model of proposed roof

